

EXISTING PHOTO - BERRY'S BAY LOOKOUT



METHOD

THE PHOTO ABOVE WAS TAKEN FROM BERRY'S BAY LOOKOUT, WHICH IS LOOKING AT THE SOUTHWEST ELEVATION OF THE SUBJECT SITE.






METHOD

THE IMAGE ABOVE SHOWS OVERLAYING OF 3D MODEL OF THE EXISTING BUILDING ON THE PHOTO PROVING ACCURACY OF 3D MODELING.


PROPOSED WORKS AND EXISTING BUILDING OVERLAY



METHOD

THE IMAGE ABOVE SHOWS OVERLAYING OF 3D MODEL OF THE EXISTING BUILDING AND PROPOSED WORKS ON THE PHOTO PROVING ACCURACY OF 3D MODELING.





METHOD

THE IMAGE ABOVE SHOWS THE PROPOSED WORKS AND THE REMAINING OF THE EXISTING BUILDING. THIS IS NOT A COMPUTER GENERATED IMAGERY (CGI). THIS IMAGE IS PREPARED FOR VIEW ANALYSIS BETWEEN THE PROPOSED WORKS AND HERITAGE CONTEXT OF THE EXISTING BUILDING VIEWING FROM A PUBLIC DOMAIN (BERRY'S BAY LOOKOUT).