201 MILLER STREET, NORTH SYDNEY, 2060 **FACADE REMEDIATION**

DEVELOPMENT APPLICATION DRAWING LIST				
SHEET NUMBER	SHEET NAME	REVISION		
DA-00-01		1		
	COVER SHEET / DRAWING LIST	1		
DA-00-02	SITE LOCATION PLAN	1		
DA-00-03	SURVEY PLAN	1		
DA-00-04	SITE SETOUT	1		
DA-00-05	SCOPING PLANS & ELEVATIONS	1		
DA-00-06	SITE ANALYSIS	1		
DA-05-01	SITE ELEVATION - WEST (EXISTING)	1		
DA-05-02	SITE ELEVATION - NORTH (EXISTING)	1		
DA-05-03	SITE ELEVATION - EAST (EXISTING)	1		
DA-05-04	SITE ELEVATION - SOUTH (EXISTING)	1		
DA-11-01	GROUND FLOOR PLAN (EXISTING)	1		
DA-12-01	TYPICAL GA FLOOR PLAN (LEVELS L01- 21)	1		
DA-20-01	GA ELEVATIONS - WEST (DEMOLITION & PROPOSED)	1		
DA-20-02	GA ELEVATIONS - SOUTH (DEMOLITION & PROPOSED)	1		
DA-20-03	GA ELEVATIONS - EAST (DEMOLITION & PROPOSED)	1		
DA-20-04	GA ELEVATIONS - NORTH (DEMOLITION & PROPOSED)	1		
DA-30-01	GA SECTIONS (PROPOSED)	1		
DA-40-01	FACADE TYPES ELEVATION - WEST & SOUTH (PROPOSED)	1		
DA-40-02	FACADE TYPES ELEVATION - EAST & NORTH (PROPOSED)	1		
DA-40-11	FACADE TYPE 01 - DETAIL	1		
DA-40-21	FACADE TYPE 02 - DETAIL	1		
DA-40-31	FACADE TYPE 03 - DETAIL	1		
DA-45-01	MATERIAL BOARD	1		
DA-50-11	EXISTING SHADOW DIAGRAMS - SPRING EQUINOX	1		
DA-50-12	PROPOSED SHADOW DIAGRAMS - SPRING EQUINOX	1		
DA-50-21	EXISTING SHADOW DIAGRAMS - AUTUMN EQUINOX	1		
DA-50-22	PROPOSED SHADOW DIAGRAMS - AUTUMN EQUINOX	1		
DA-50-31	EXISTING SHADOW DIAGRAMS - WINTER SOLSTICE	1		
DA-50-32	PROPOSED SHADOW DIAGRAMS - WINTER SOLSTICE	1		
DA-75-01	RENDER 01 - MILLER ST (SOUTH EAST)	1		
DA-75-02	RENDER 02 - MILLER ST (NORTH EAST)	1		
DA-90-01	NOTIFICATION PLAN	1		



ALL EXISTING CONDITIONS TO BE CHECKED ON SITE. ALL DIMENSIONS AND SETOUTS TO BE VERIFIED PRIOR TO COMMENCEMENT ON SITE. ALL OMISSIONS OR DISCREPANCIES TO BE NOTIFIED TO THE ARCHITECT.

THE COPYRIGHT OF THIS DRAWING TOGETHER WITH ANY OTHER DOCUMENTS PREPARED BY SISSONS REMAINS THE PROPERTY OF SISSONS. SISSONS GRANTS LICENCE FOR THE USE OF THIS DOCUMENT FOR THE PURPOSE FOR WHICH IT IS INTENDED. THE LICENCE IS NOT TRANSFERABLE WITHOUT THE PERMISSION OF

Nominated Architect: Nick Sissons NSW ARB 7210

I. DESIGN RESOLUTION
I.1 The drawings show the general architectural intent for the purposes of th
Development Application.

1.2 The internal layouts shown are indicative and subject to further detailed design

1.3 Dimensions given are general and subject to detailed design resolution 1.4 Landscaping shown is indicative only and subject to further detailed design. 1.5 The location of plant, equipment and services as shown on drawings is indicative only and subject to further detailed design development. Minor elements eg flues, vent pipes, aerials etc have been omitted for clarity

2. GRAPHIC REPRESENTATION2.1 Generic colours have been used on to indicate the design intent and are not accurate representations of the actual colours of the selected materials. 2.2 Colours on plans are used for diagrammatic purposes and do not reflect the colours of the selected materials

3. EXISTING STRUCTURES AND SERVICES3.1 The extent and location of the existing services and structures shown on drawings is based on the survey information provided to date. Final locations are to be determined on

3.2 Existing levels shown on the drawings are based upon the existing survey information provided or extrapolated from existing spot levels provided.

3.3 All levels are relative to the Australian Height Datum (AHD)

Rev	Date	Revision Description			
Α	19.10.22	DRAFT DA			
1	20.04.23	DA SUBMISSION			
OI:	Olima				

The Trust Company (Australia) Limited as trustee for 201 Miller Sub Trust c/o LaSalle Investment Management

201 Miller Street

Architect

sissons.

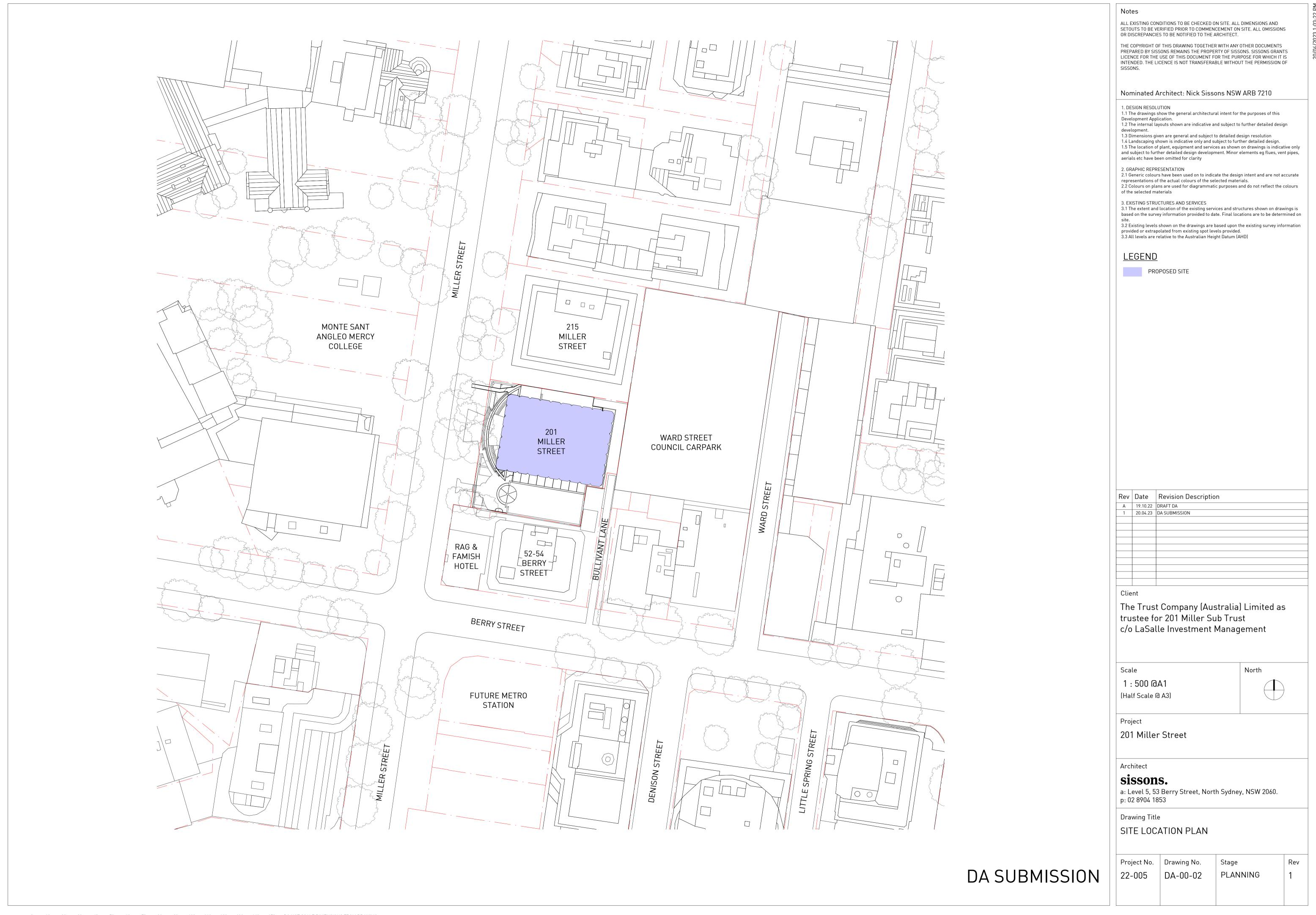
a: Level 5, 53 Berry Street, North Sydney, NSW 2060. p: 02 8904 1853

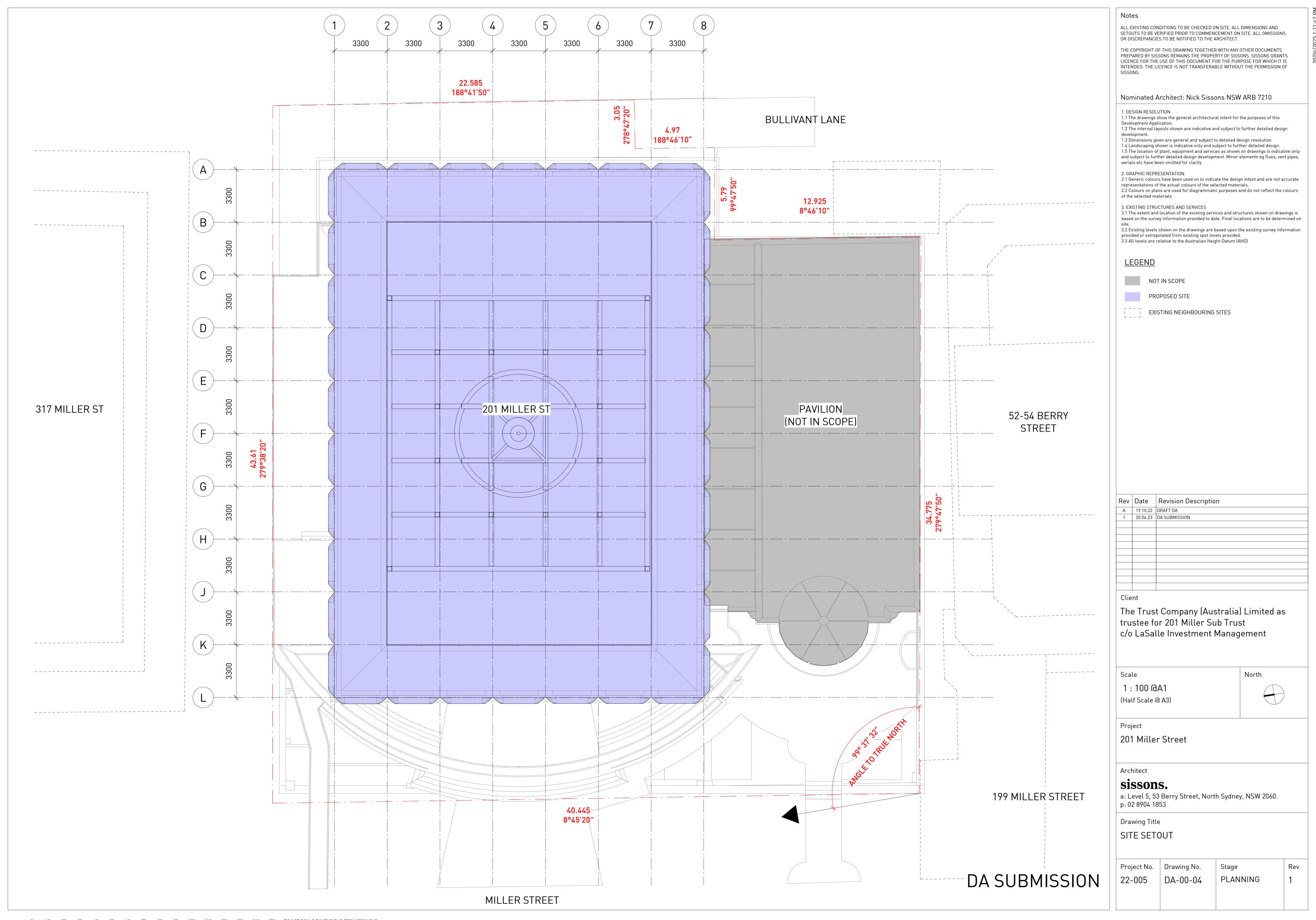
Drawing Title

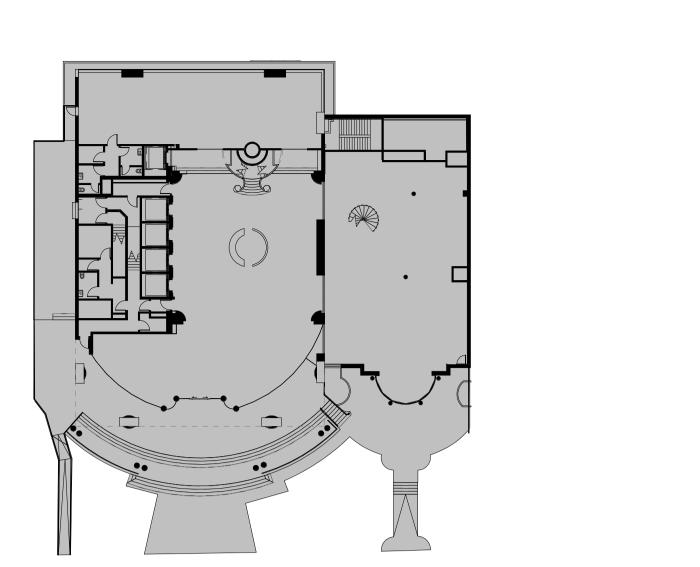
COVER SHEET / DRAWING LIST

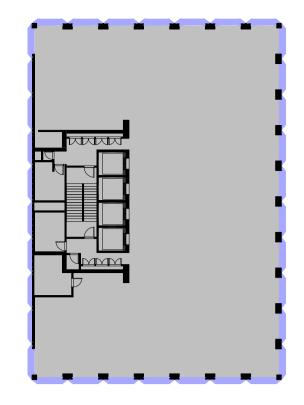
Project No.	Drawing No.	Stage	Rev
22-005	DA-00-01	PLANNING	1

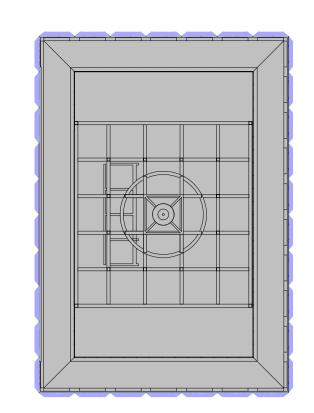
DA SUBMISSION





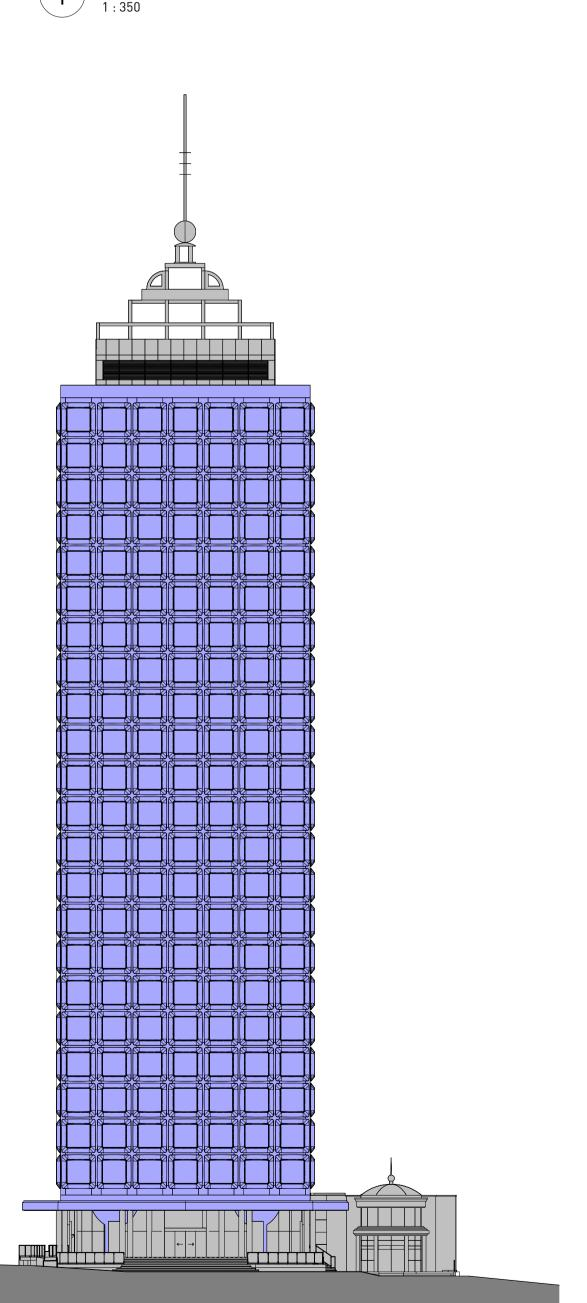







SCOPING - TYPICAL COMMERCIAL PLAN (L01-21)






SCOPING - GROUND LEVEL

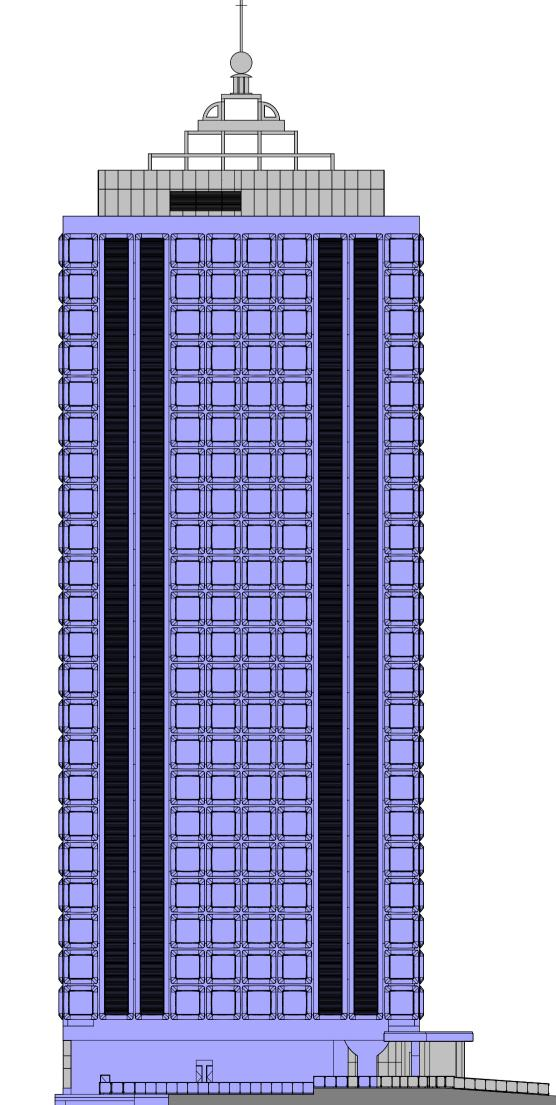







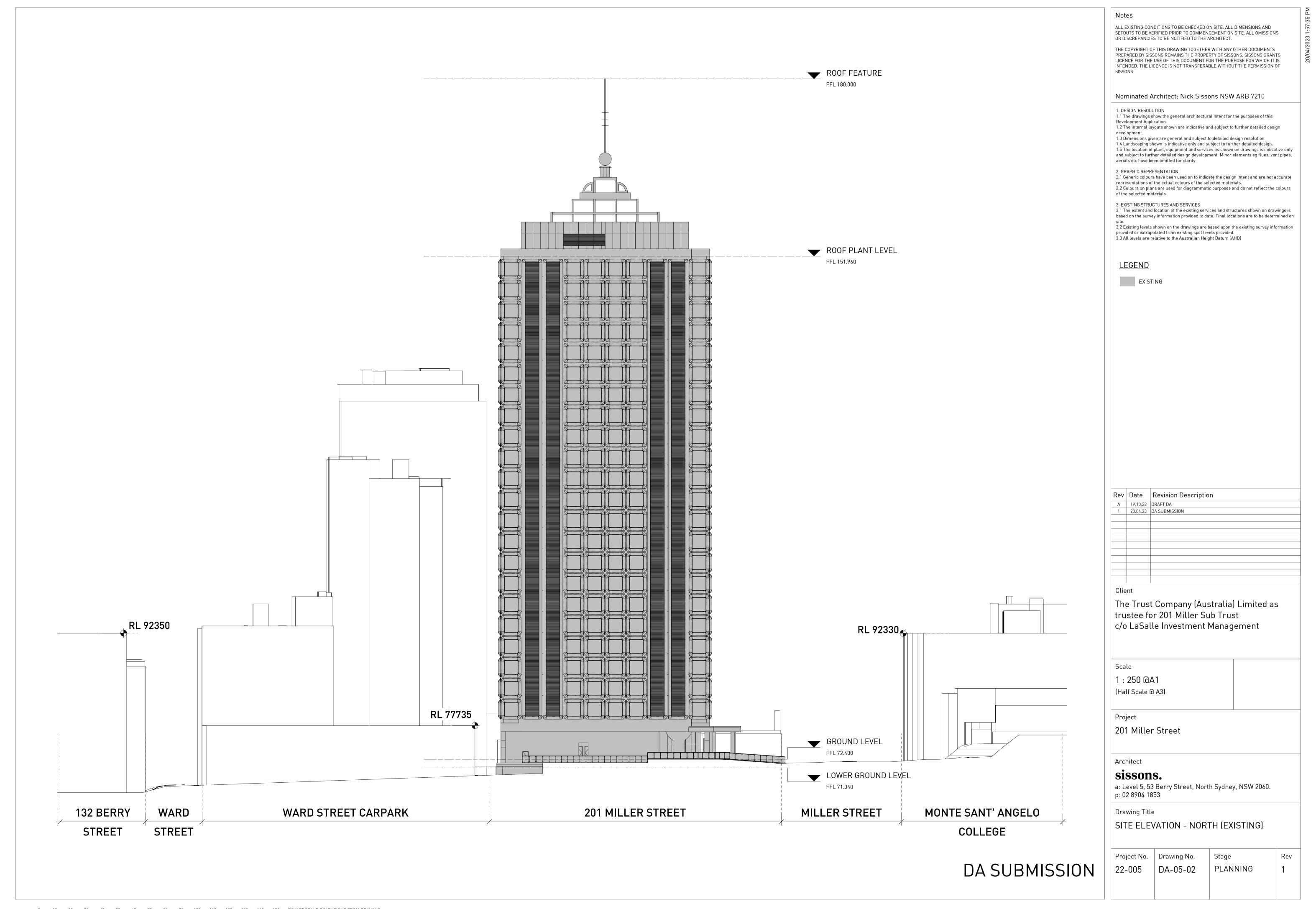



6 SCOPING ELEVATION - EAST



SCOPING ELEVATION - NORTH



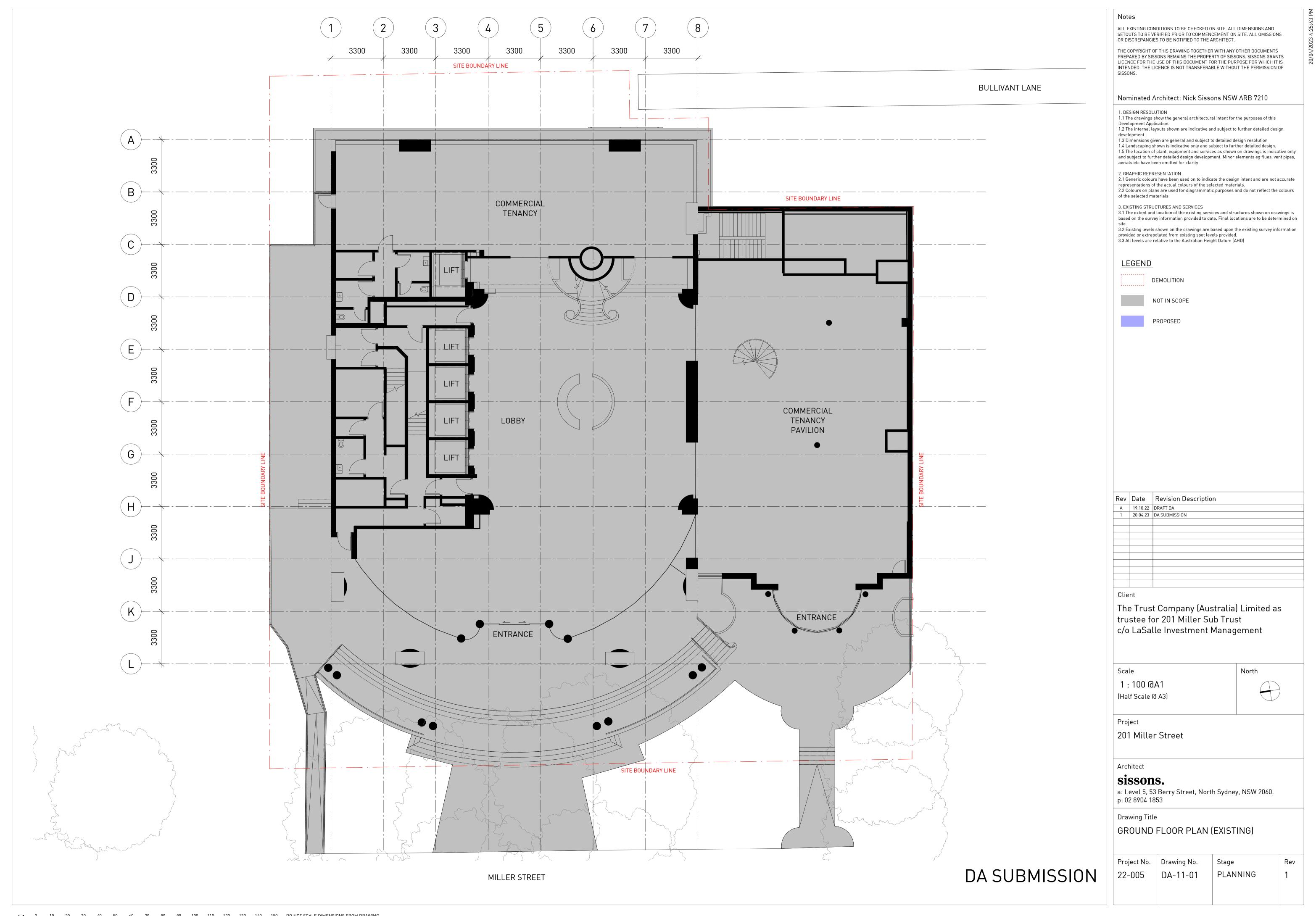


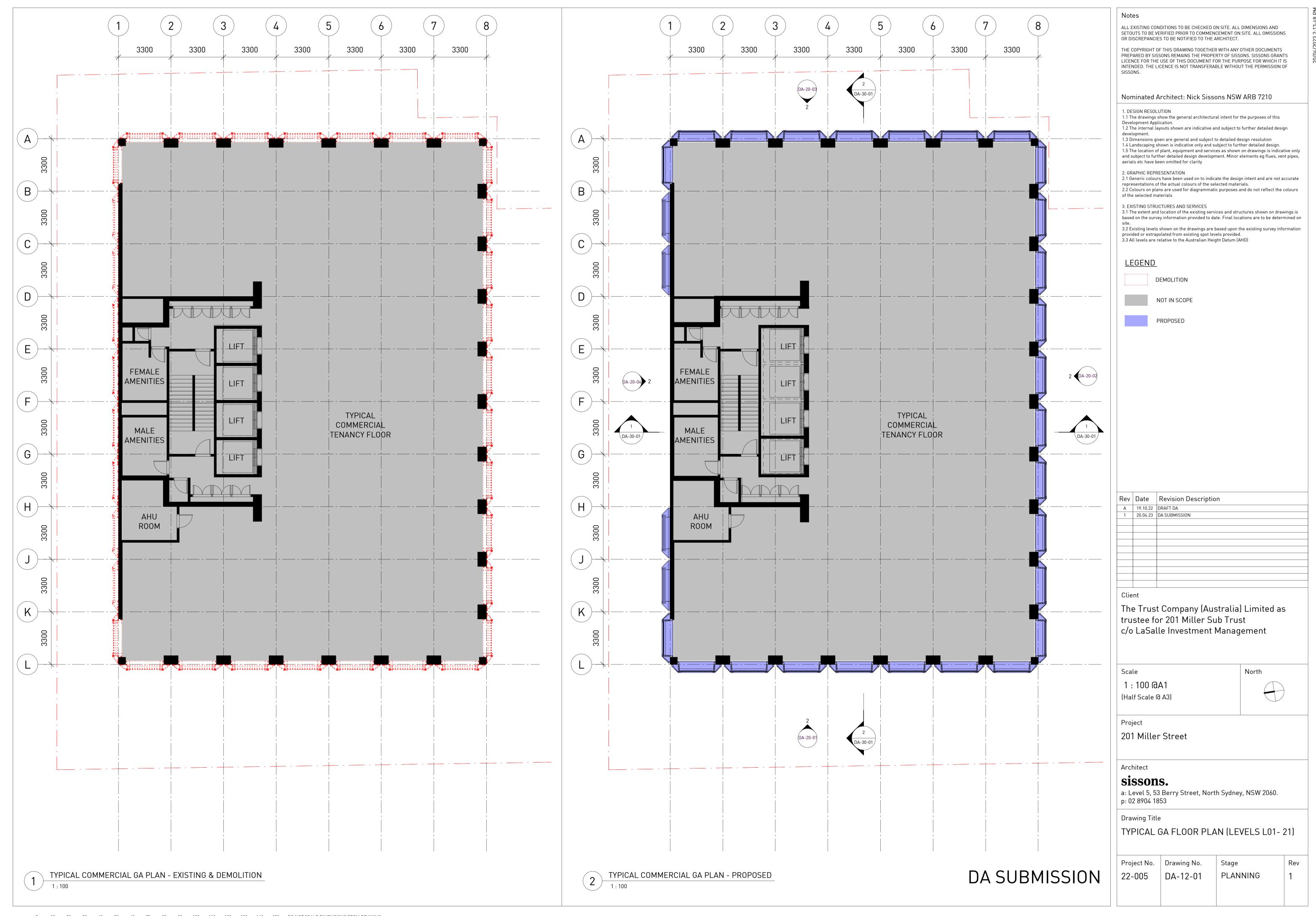



A1 0 10 20 30 40 50 60 70 80 90 100 110 120 130 140 150 DO NOT SCALE DIMENSIONS FROM Document Set ID: 9402036

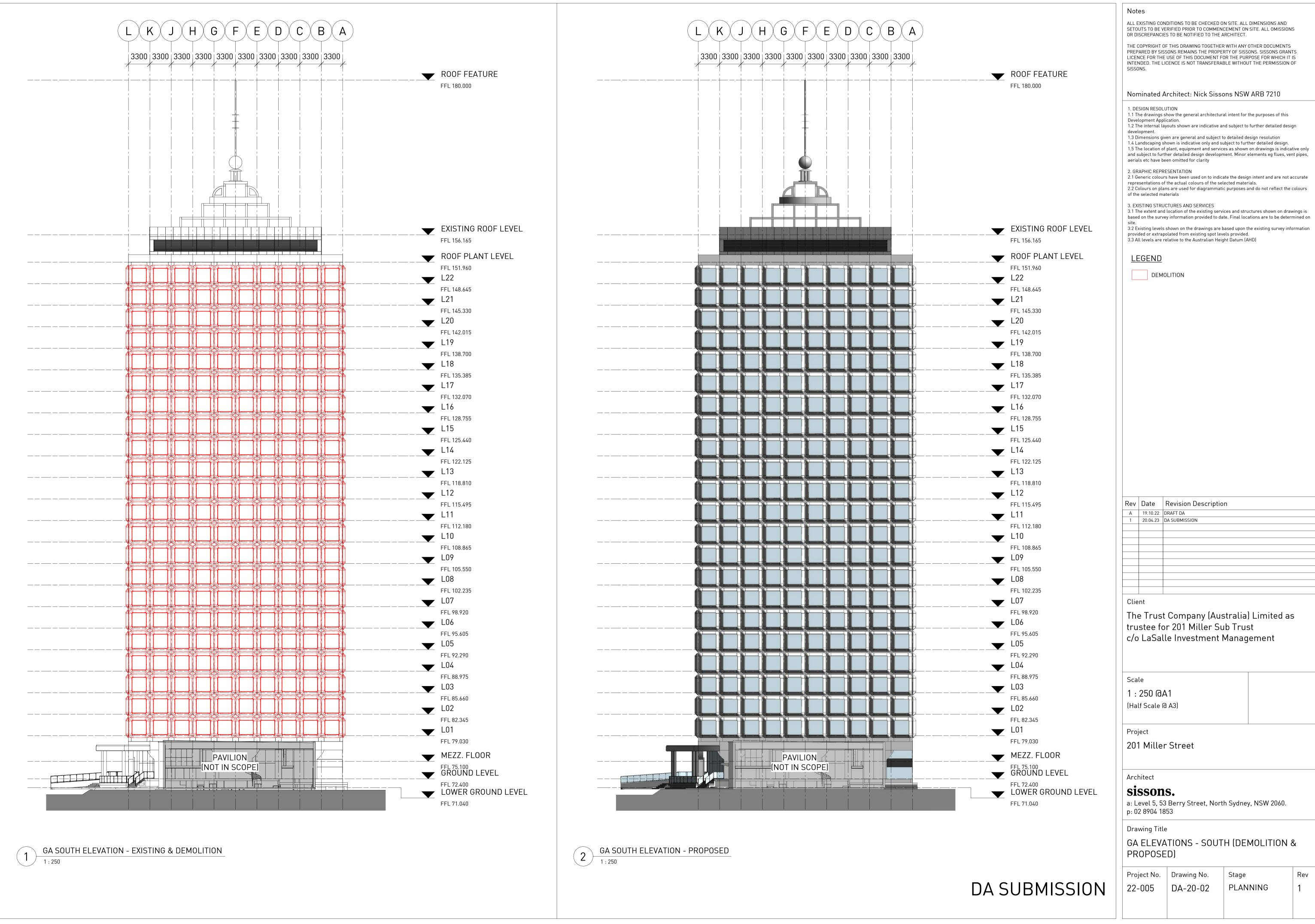
Notes


Notes








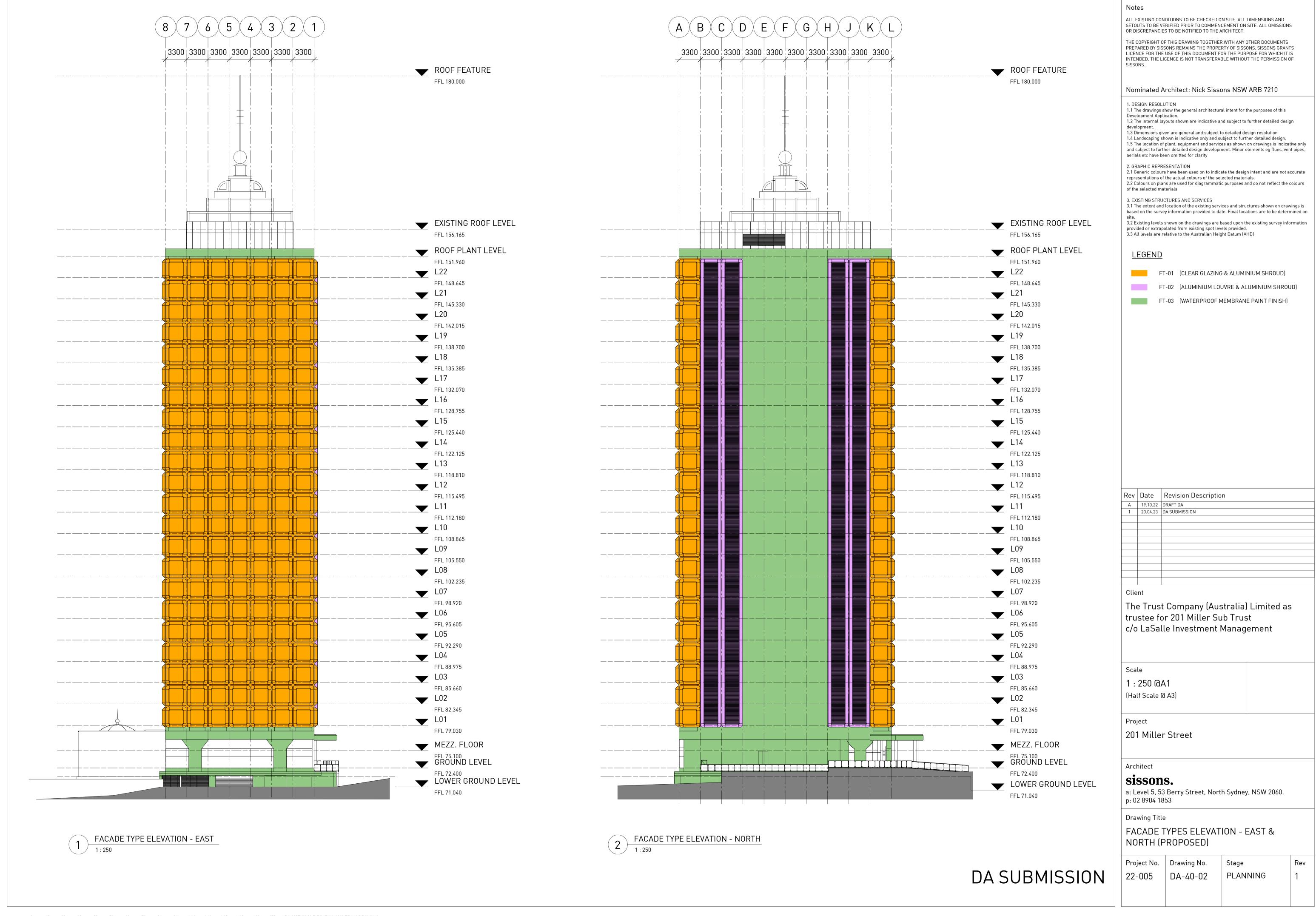


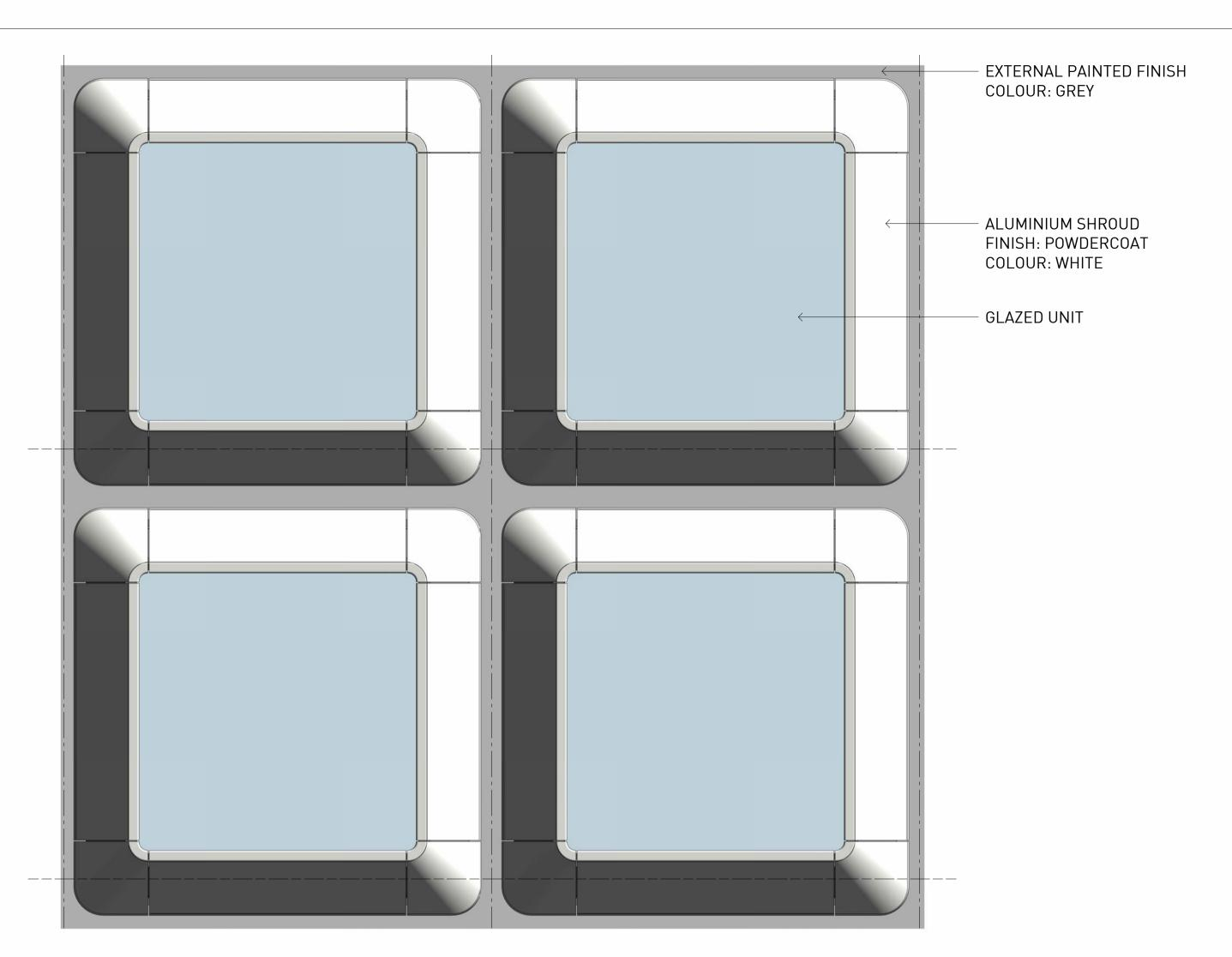


Notes

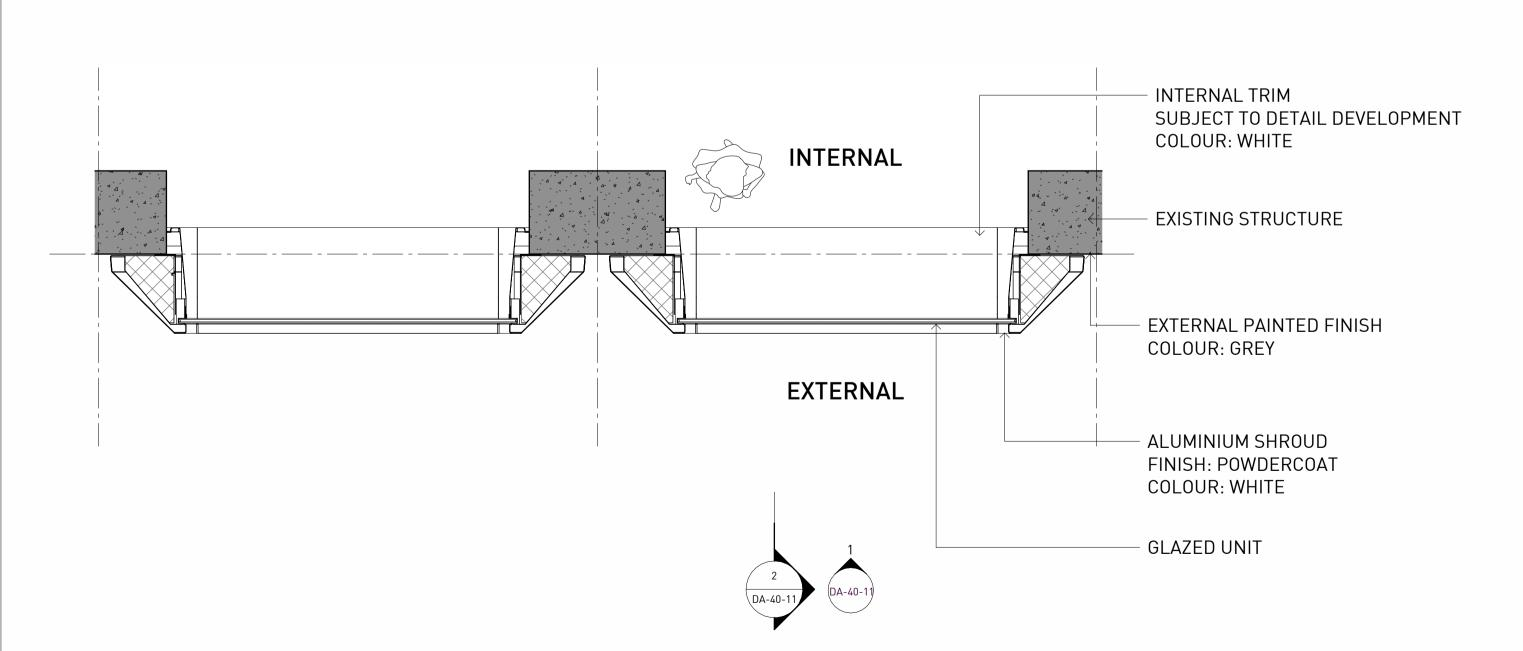


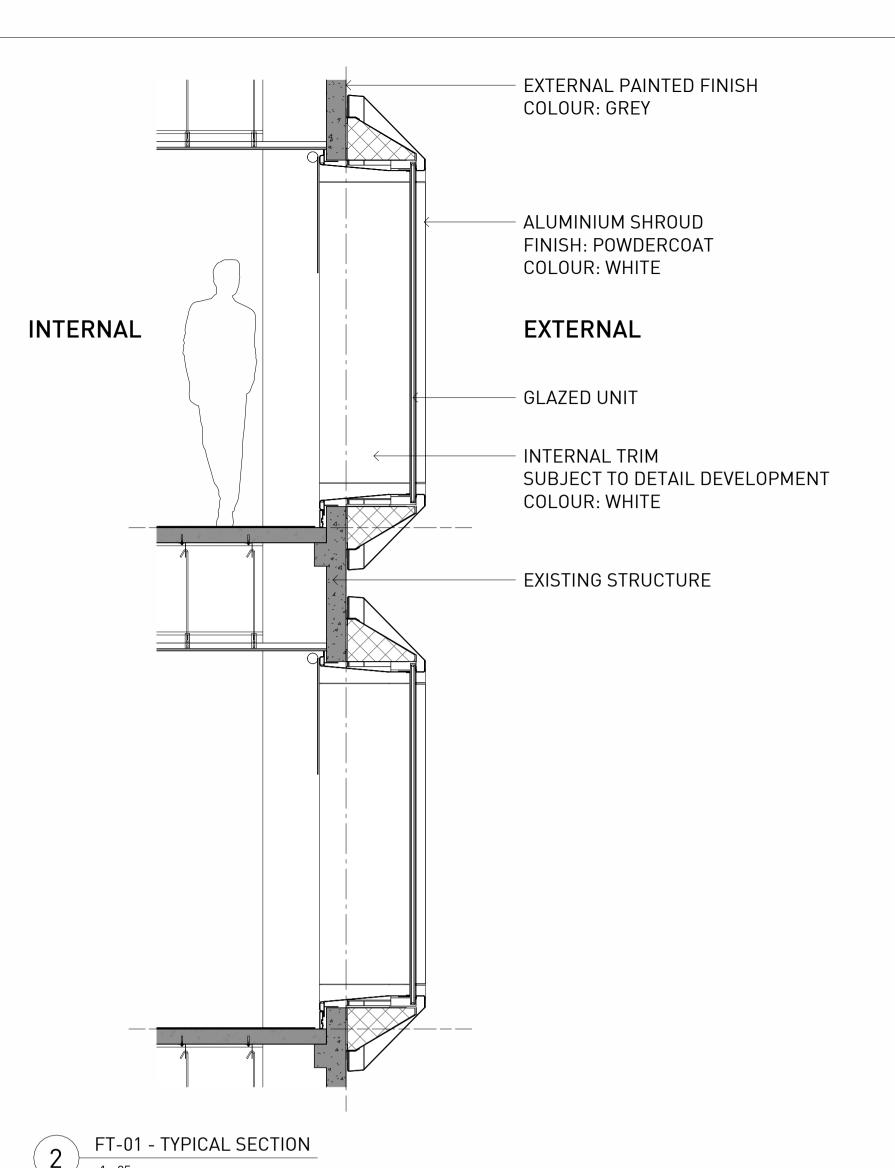






FT-01 - TYPICAL EXTERNAL ELEVATION





THE COPYRIGHT OF THIS DRAWING TOGETHER WITH ANY OTHER DOCUMENTS PREPARED BY SISSONS REMAINS THE PROPERTY OF SISSONS. SISSONS GRANTS LICENCE FOR THE USE OF THIS DOCUMENT FOR THE PURPOSE FOR WHICH IT IS INTENDED. THE LICENCE IS NOT TRANSFERABLE WITHOUT THE PERMISSION OF

Nominated Architect: Nick Sissons NSW ARB 7210

1.1 The drawings show the general architectural intent for the purposes of this

Development Application. 1.2 The internal layouts shown are indicative and subject to further detailed design

1.3 Dimensions given are general and subject to detailed design resolution 1.4 Landscaping shown is indicative only and subject to further detailed design. 1.5 The location of plant, equipment and services as shown on drawings is indicative only and subject to further detailed design development. Minor elements eg flues, vent pipes,

2. GRAPHIC REPRESENTATION

aerials etc have been omitted for clarity

Notes

2.1 Generic colours have been used on to indicate the design intent and are not accurate representations of the actual colours of the selected materials. 2.2 Colours on plans are used for diagrammatic purposes and do not reflect the colours of the selected materials

3. EXISTING STRUCTURES AND SERVICES

3.1 The extent and location of the existing services and structures shown on drawings is based on the survey information provided to date. Final locations are to be determined on

3.2 Existing levels shown on the drawings are based upon the existing survey information provided or extrapolated from existing spot levels provided. 3.3 All levels are relative to the Australian Height Datum (AHD)

<u>LEGEND</u>

EXISTING STRUCTURE

Rev	Date	Revision Description		
Α	19.10.22	DRAFT DA		
1	20.04.23	DA SUBMISSION		
Clie	nt			

The Trust Company (Australia) Limited as trustee for 201 Miller Sub Trust c/o LaSalle Investment Management

Scale 1 : 25 @A1 (Half Scale @ A3)

Project

201 Miller Street

Architect

DA SUBMISSION

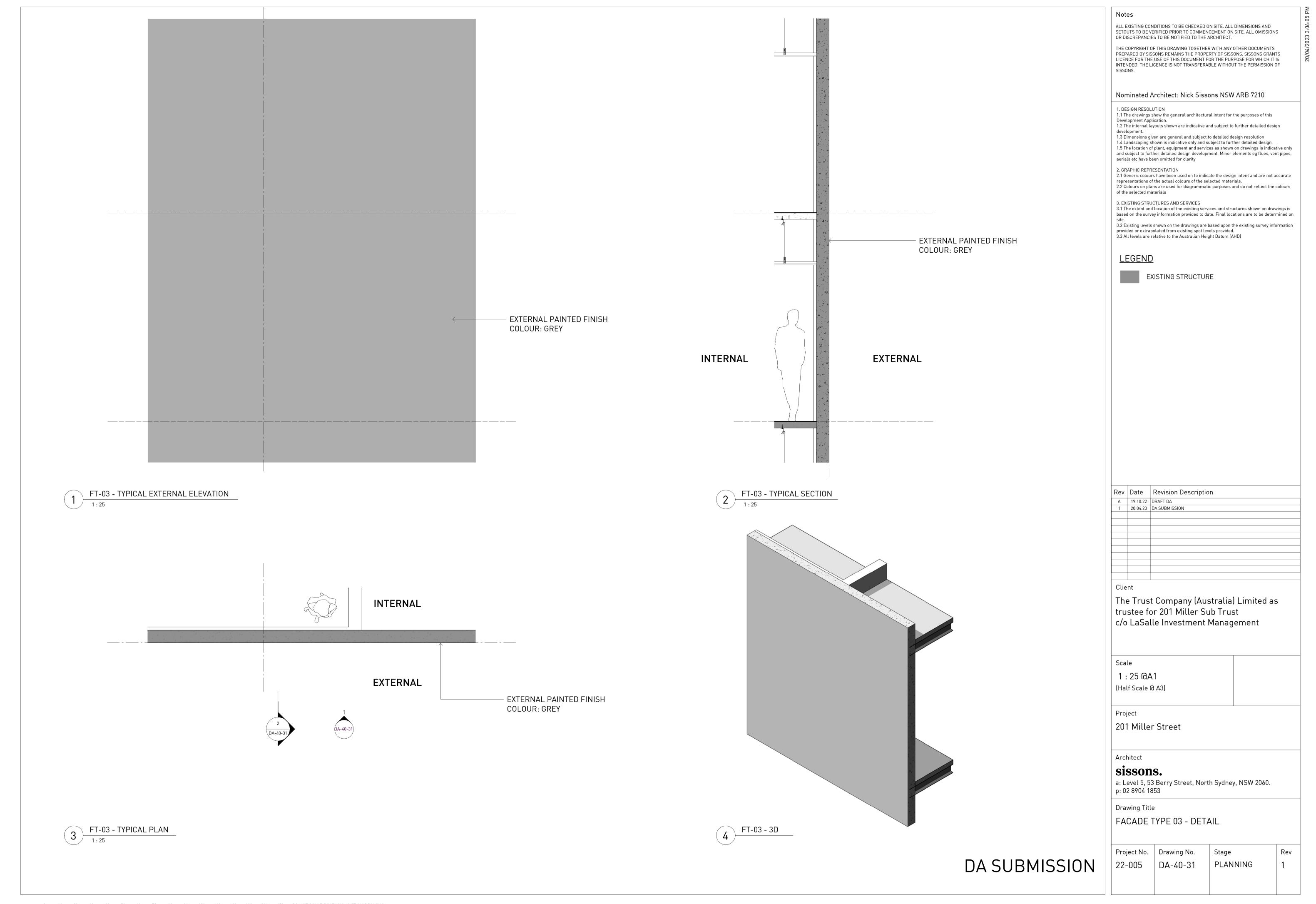
sissons.

a: Level 5, 53 Berry Street, North Sydney, NSW 2060. p: 02 8904 1853

Drawing Title

FACADE TYPE 01 - DETAIL

	Project No.	Drawing No.	Stage	Rev	
	22-005	DA-40-11	PLANNING	1	







DA SUBMISSION

ALL EXISTING CONDITIONS TO BE CHECKED ON SITE. ALL DIMENSIONS AND SETOUTS TO BE VERIFIED PRIOR TO COMMENCEMENT ON SITE. ALL OMISSIONS OR DISCREPANCIES TO BE NOTIFIED TO THE ARCHITECT. THE COPYRIGHT OF THIS DRAWING TOGETHER WITH ANY OTHER DOCUMENTS PREPARED BY SISSONS REMAINS THE PROPERTY OF SISSONS. SISSONS GRANTS LICENCE FOR THE USE OF THIS DOCUMENT FOR THE PURPOSE FOR WHICH IT IS INTENDED. THE LICENCE IS NOT TRANSFERABLE WITHOUT THE PERMISSION OF Nominated Architect: Nick Sissons NSW ARB 7210 1.1 The drawings show the general architectural intent for the purposes of this Development Application. 1.2 The internal layouts shown are indicative and subject to further detailed design 1.3 Dimensions given are general and subject to detailed design resolution 1.4 Landscaping shown is indicative only and subject to further detailed design. 1.5 The location of plant, equipment and services as shown on drawings is indicative only and subject to further detailed design development. Minor elements eg flues, vent pipes, aerials etc have been omitted for clarity 2. GRAPHIC REPRESENTATION 2.1 Generic colours have been used on to indicate the design intent and are not accurate representations of the actual colours of the selected materials. 2.2 Colours on plans are used for diagrammatic purposes and do not reflect the colours of the selected materials 3. EXISTING STRUCTURES AND SERVICES
3.1 The extent and location of the existing services and structures shown on drawings is based on the survey information provided to date. Final locations are to be determined on 3.2 Existing levels shown on the drawings are based upon the existing survey information provided or extrapolated from existing spot levels provided. 3.3 All levels are relative to the Australian Height Datum (AHD) **LEGEND** PUBLIC SQUARES

AREA OF SIGNIFICANCE

PUBLIC RECREATION (RE1)

BUILDING FOOTPRINT

EXISTING SHADOW EXTENT

— PROPOSED SHADOW EXTENT

SHADOW CAST

Rev Date Revision Description A 19.10.22 DRAFT DA
1 20.04.23 DA SUBMISSION

The Trust Company (Australia) Limited as

trustee for 201 Miller Sub Trust c/o LaSalle Investment Management

Scale 1 : 2000 @A1 (Half Scale @ A3)

Project

201 Miller Street

Architect

sissons.

a: Level 5, 53 Berry Street, North Sydney, NSW 2060. p: 02 8904 1853

Drawing Title

EXISTING SHADOW DIAGRAMS - SPRING EQUINOX

oject No.	Drawing No.	Stage	Rev	
2-005	DA-50-11	PLANNING	1	

SPRING EQUINOX 1500 - EXISTING
1:2000







SPRING EQUINOX 1200 - PROPOSED

DA SUBMISSION

ALL EXISTING CONDITIONS TO BE CHECKED ON SITE. ALL DIMENSIONS AND SETOUTS TO BE VERIFIED PRIOR TO COMMENCEMENT ON SITE. ALL OMISSIONS OR DISCREPANCIES TO BE NOTIFIED TO THE ARCHITECT. THE COPYRIGHT OF THIS DRAWING TOGETHER WITH ANY OTHER DOCUMENTS PREPARED BY SISSONS REMAINS THE PROPERTY OF SISSONS. SISSONS GRANTS LICENCE FOR THE USE OF THIS DOCUMENT FOR THE PURPOSE FOR WHICH IT IS INTENDED. THE LICENCE IS NOT TRANSFERABLE WITHOUT THE PERMISSION OF Nominated Architect: Nick Sissons NSW ARB 7210 1.1 The drawings show the general architectural intent for the purposes of this Development Application. 1.2 The internal layouts shown are indicative and subject to further detailed design 1.3 Dimensions given are general and subject to detailed design resolution 1.4 Landscaping shown is indicative only and subject to further detailed design. 1.5 The location of plant, equipment and services as shown on drawings is indicative only and subject to further detailed design development. Minor elements eg flues, vent pipes, aerials etc have been omitted for clarity 2. GRAPHIC REPRESENTATION 2.1 Generic colours have been used on to indicate the design intent and are not accurate representations of the actual colours of the selected materials. 2.2 Colours on plans are used for diagrammatic purposes and do not reflect the colours of the selected materials

3. EXISTING STRUCTURES AND SERVICES
3.1 The extent and location of the existing services and structures shown on drawings is based on the survey information provided to date. Final locations are to be determined on

3.2 Existing levels shown on the drawings are based upon the existing survey information provided or extrapolated from existing spot levels provided. 3.3 All levels are relative to the Australian Height Datum (AHD)

LEGEND

AREA OF SIGNIFICANCE PUBLIC RECREATION (RE1) BUILDING FOOTPRINT

PUBLIC SQUARES

SHADOW CAST EXISTING SHADOW EXTENT

— PROPOSED SHADOW EXTENT

Rev Date Revision Description 1 20.04.23 DA SUBMISSION

The Trust Company (Australia) Limited as trustee for 201 Miller Sub Trust c/o LaSalle Investment Management

Scale 1 : 2000 @A1 (Half Scale @ A3)

Project

201 Miller Street

Architect

sissons.

a: Level 5, 53 Berry Street, North Sydney, NSW 2060. p: 02 8904 1853

Drawing Title

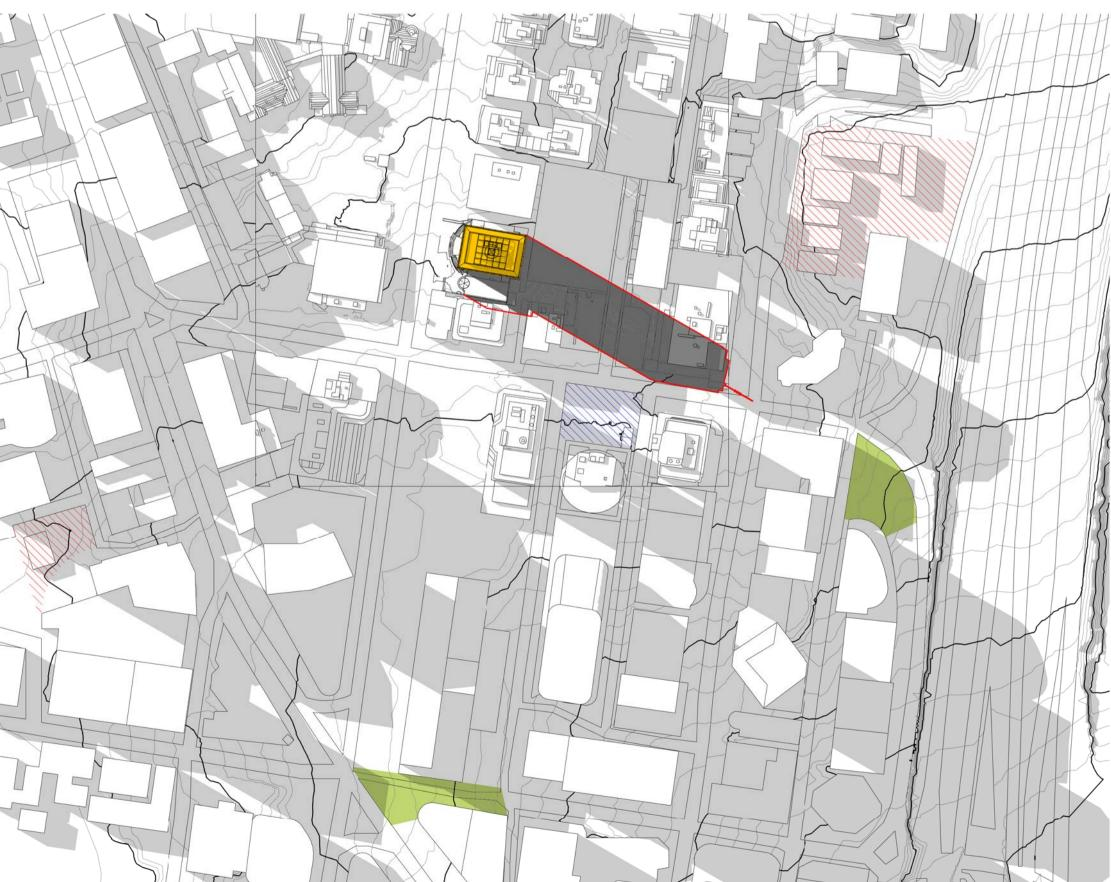
PROPOSED SHADOW DIAGRAMS - SPRING EQUINOX

Project No.	Drawing No.	Stage	Rev	
22-005	DA-50-12	PLANNING	1	



AUTUMN EQUINOX 1200 - EXISTING

AUTUMN EQUINOX 0900 - EXISTING



3 AUTUMN EQUINOX 1500 - EXISTING
1:2000

DA SUBMISSION

ALL EXISTING CONDITIONS TO BE CHECKED ON SITE. ALL DIMENSIONS AND SETOUTS TO BE VERIFIED PRIOR TO COMMENCEMENT ON SITE. ALL OMISSIONS OR DISCREPANCIES TO BE NOTIFIED TO THE ARCHITECT. THE COPYRIGHT OF THIS DRAWING TOGETHER WITH ANY OTHER DOCUMENTS PREPARED BY SISSONS REMAINS THE PROPERTY OF SISSONS. SISSONS GRANTS LICENCE FOR THE USE OF THIS DOCUMENT FOR THE PURPOSE FOR WHICH IT IS INTENDED. THE LICENCE IS NOT TRANSFERABLE WITHOUT THE PERMISSION OF Nominated Architect: Nick Sissons NSW ARB 7210 1. DESIGN RESOLUTION 1.1 The drawings show the general architectural intent for the purposes of this Development Application. 1.2 The internal layouts shown are indicative and subject to further detailed design 1.3 Dimensions given are general and subject to detailed design resolution 1.4 Landscaping shown is indicative only and subject to further detailed design. 1.5 The location of plant, equipment and services as shown on drawings is indicative only and subject to further detailed design development. Minor elements eg flues, vent pipes, aerials etc have been omitted for clarity 2. GRAPHIC REPRESENTATION 2.1 Generic colours have been used on to indicate the design intent and are not accurate representations of the actual colours of the selected materials. 2.2 Colours on plans are used for diagrammatic purposes and do not reflect the colours of the selected materials

3. EXISTING STRUCTURES AND SERVICES3.1 The extent and location of the existing services and structures shown on drawings is based on the survey information provided to date. Final locations are to be determined on

3.2 Existing levels shown on the drawings are based upon the existing survey information

provided or extrapolated from existing spot levels provided.

3.3 All levels are relative to the Australian Height Datum (AHD)

LEGEND

PUBLIC SQUARES

PUBLIC RECREATION (RE1)

AREA OF SIGNIFICANCE

SHADOW CAST

EXISTING SHADOW EXTENT

— PROPOSED SHADOW EXTENT

BUILDING FOOTPRINT

Rev Date Revision Description

A 19.10.22 DRAFT DA
1 20.04.23 DA SUBMISSION

Client

The Trust Company (Australia) Limited as trustee for 201 Miller Sub Trust c/o LaSalle Investment Management

Scale

1:2000 @A1 (Half Scale @ A3)

Project

201 Miller Street

Architect

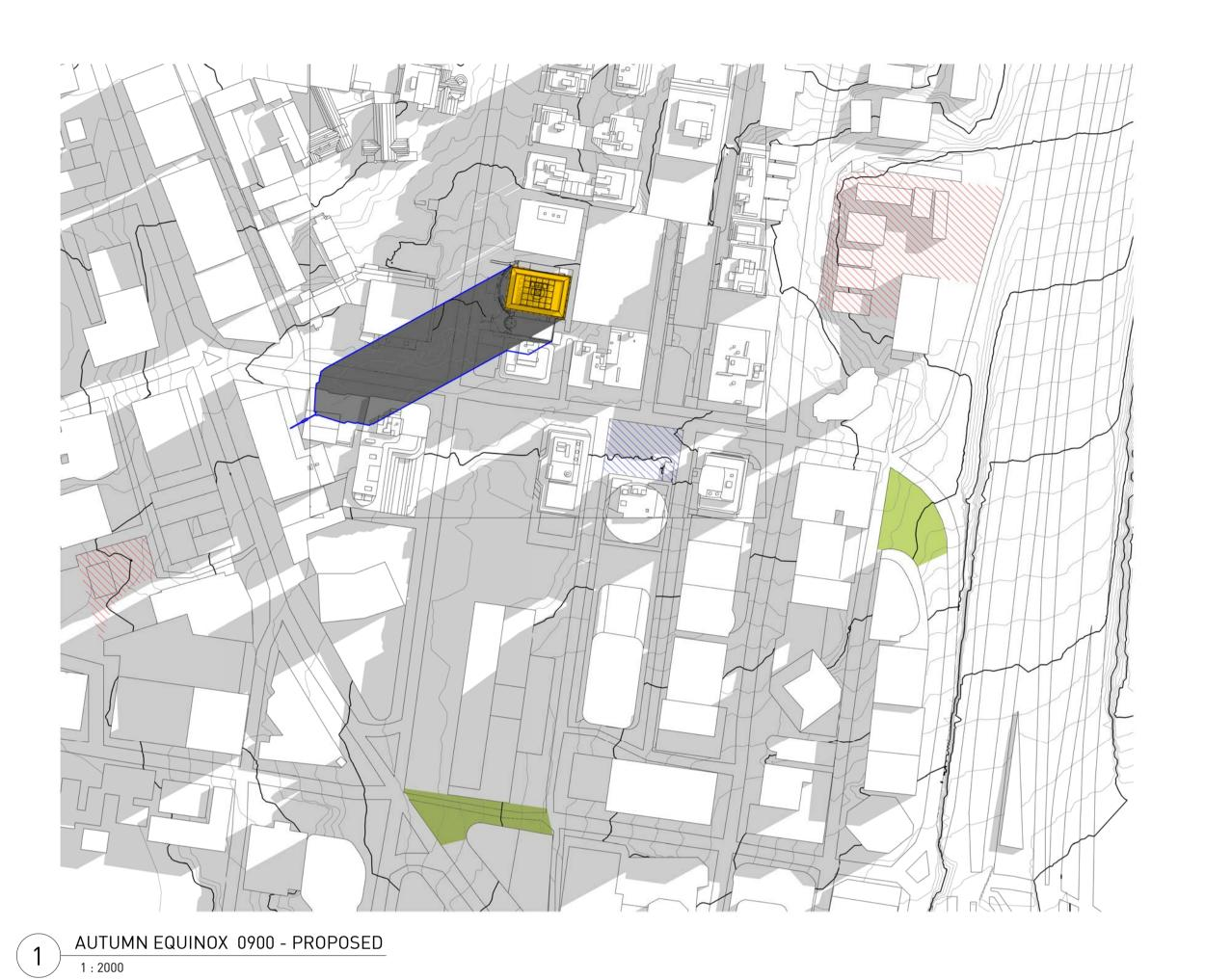
sissons.

a: Level 5, 53 Berry Street, North Sydney, NSW 2060. p: 02 8904 1853

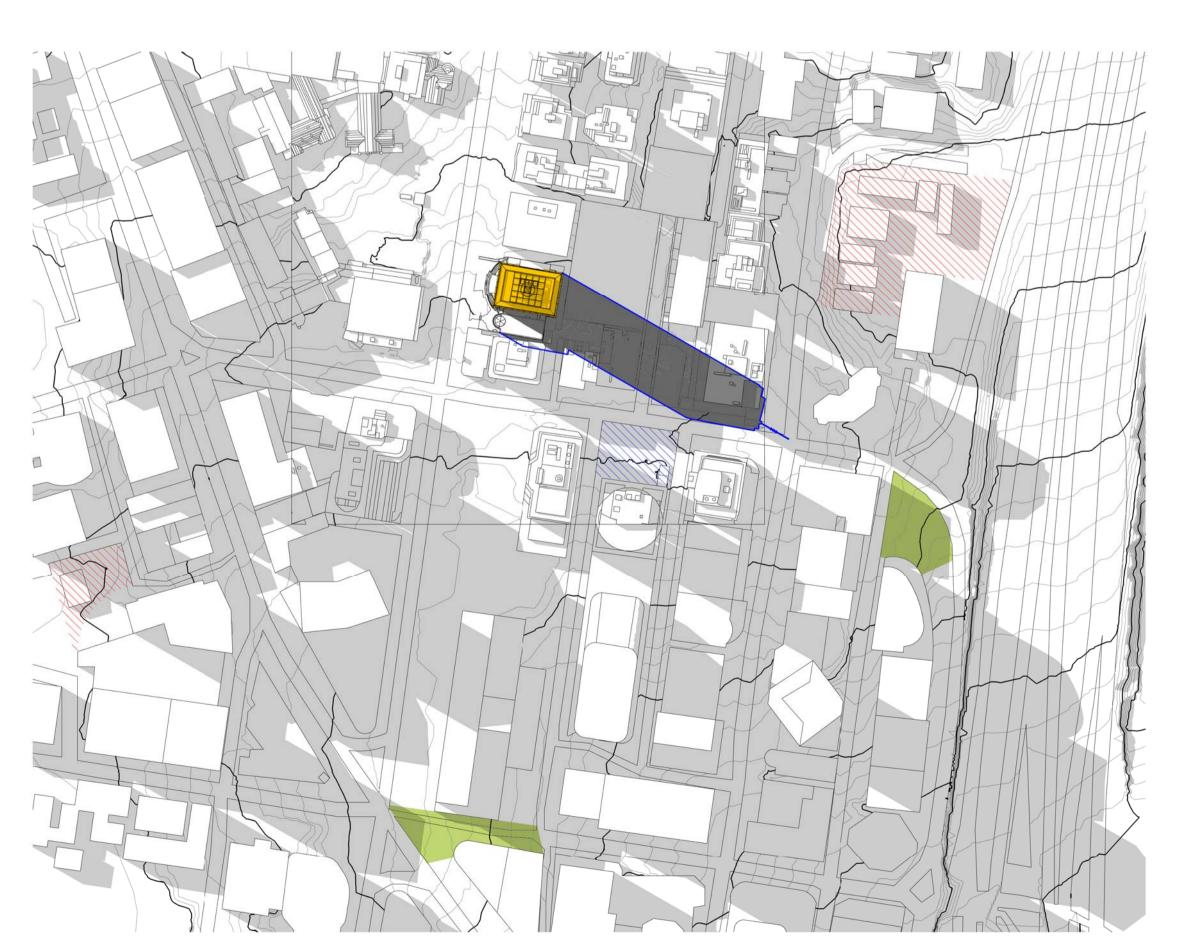
Drawing Title

EXISTING SHADOW DIAGRAMS - AUTUMN EQUINOX

Project No.	Drawing No.	Stage	Rev
22-005	DA-50-21	PLANNING	1



AUTUMN EQUINOX 1200 - PROPOSED



ALL EXISTING CONDITIONS TO BE CHECKED ON SITE. ALL DIMENSIONS AND SETOUTS TO BE VERIFIED PRIOR TO COMMENCEMENT ON SITE. ALL OMISSIONS OR DISCREPANCIES TO BE NOTIFIED TO THE ARCHITECT.

THE COPYRIGHT OF THIS DRAWING TOGETHER WITH ANY OTHER DOCUMENTS PREPARED BY SISSONS REMAINS THE PROPERTY OF SISSONS. SISSONS GRANTS LICENCE FOR THE USE OF THIS DOCUMENT FOR THE PURPOSE FOR WHICH IT IS INTENDED. THE LICENCE IS NOT TRANSFERABLE WITHOUT THE PERMISSION OF

Nominated Architect: Nick Sissons NSW ARB 7210

1.1 The drawings show the general architectural intent for the purposes of this Development Application.

1.2 The internal layouts shown are indicative and subject to further detailed design

1.3 Dimensions given are general and subject to detailed design resolution 1.4 Landscaping shown is indicative only and subject to further detailed design. 1.5 The location of plant, equipment and services as shown on drawings is indicative only and subject to further detailed design development. Minor elements eg flues, vent pipes, aerials etc have been omitted for clarity

2. GRAPHIC REPRESENTATION

2.1 Generic colours have been used on to indicate the design intent and are not accurate representations of the actual colours of the selected materials. 2.2 Colours on plans are used for diagrammatic purposes and do not reflect the colours of the selected materials

3. EXISTING STRUCTURES AND SERVICES3.1 The extent and location of the existing services and structures shown on drawings is based on the survey information provided to date. Final locations are to be determined on

3.2 Existing levels shown on the drawings are based upon the existing survey information provided or extrapolated from existing spot levels provided. 3.3 All levels are relative to the Australian Height Datum (AHD)

LEGEND

PUBLIC SQUARES

AREA OF SIGNIFICANCE

PUBLIC RECREATION (RE1)

BUILDING FOOTPRINT

SHADOW CAST

EXISTING SHADOW EXTENT

— PROPOSED SHADOW EXTENT

Rev Date Revision Description 1 20.04.23 DA SUBMISSION

The Trust Company (Australia) Limited as trustee for 201 Miller Sub Trust c/o LaSalle Investment Management

Scale

1 : 2000 @A1 (Half Scale @ A3)

Project

201 Miller Street

Architect

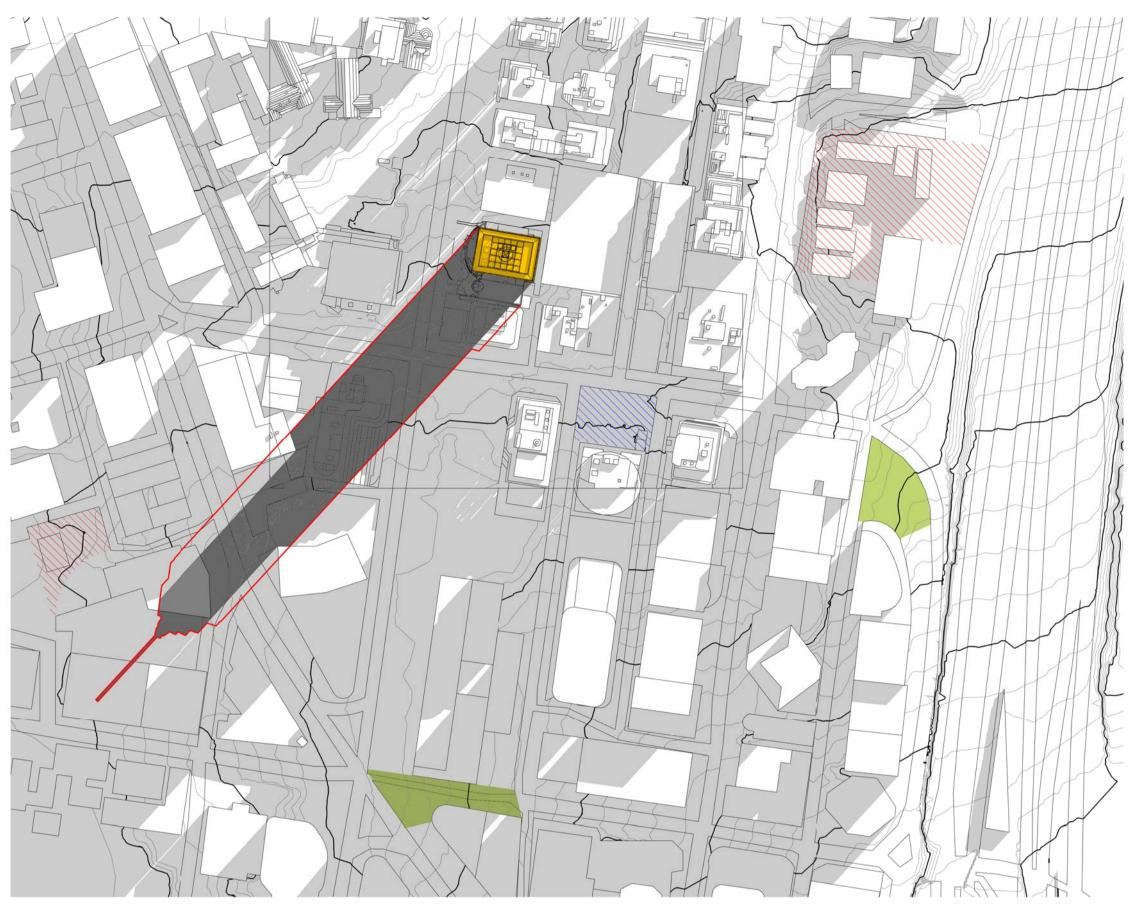
sissons.

a: Level 5, 53 Berry Street, North Sydney, NSW 2060. p: 02 8904 1853

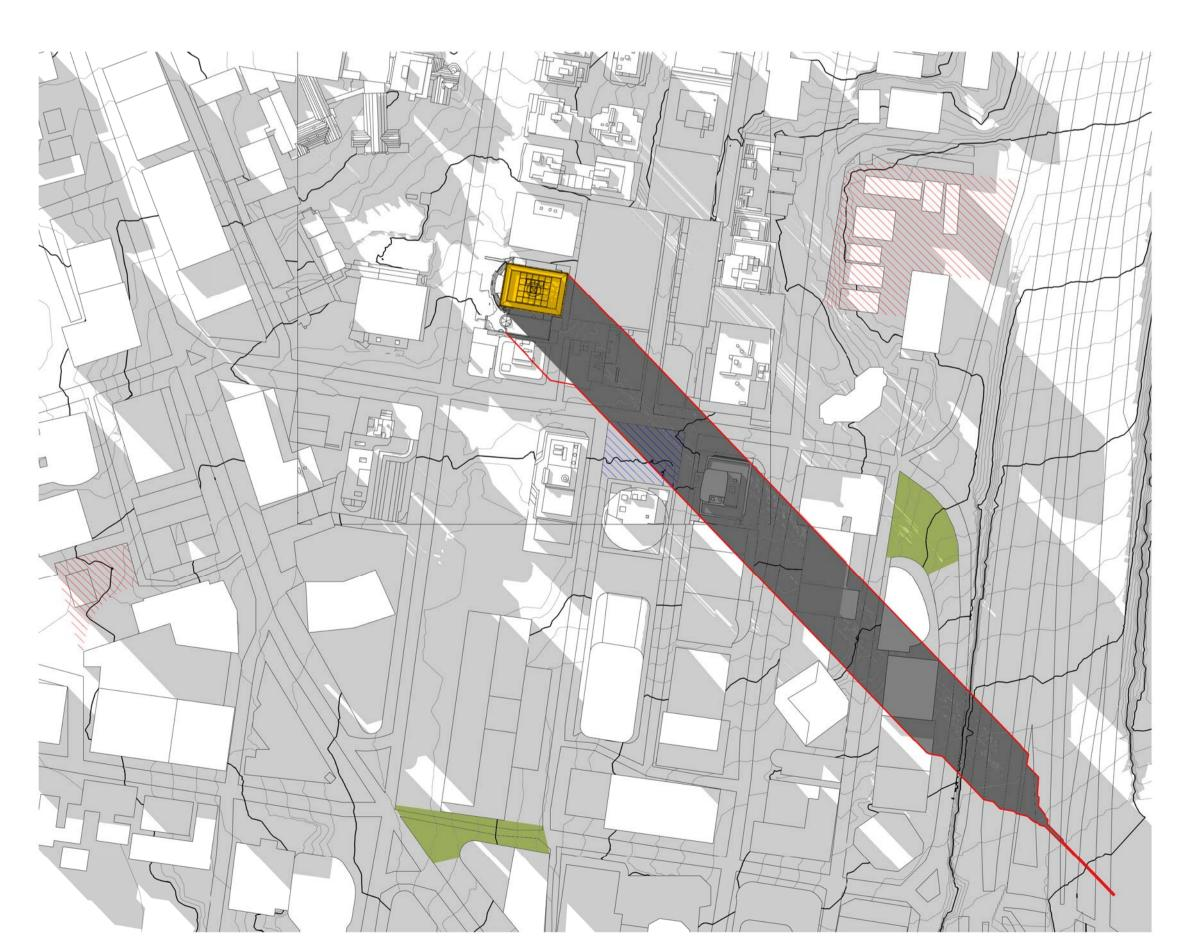
Drawing Title

PROPOSED SHADOW DIAGRAMS - AUTUMN EQUINOX

Project No.	Drawing No.	Stage	Rev	
22-005	DA-50-22	PLANNING	1	



WINTER SOLSTICE 0900 - EXISTING
1:2000



WINTER SOLSTICE 1500 - EXISTING
1:2000



WINTER SOLSTICE 1200 - EXISTING

ALL EXISTING CONDITIONS TO BE CHECKED ON SITE. ALL DIMENSIONS AND SETOUTS TO BE VERIFIED PRIOR TO COMMENCEMENT ON SITE. ALL OMISSIONS OR DISCREPANCIES TO BE NOTIFIED TO THE ARCHITECT.

THE COPYRIGHT OF THIS DRAWING TOGETHER WITH ANY OTHER DOCUMENTS PREPARED BY SISSONS REMAINS THE PROPERTY OF SISSONS. SISSONS GRANTS LICENCE FOR THE USE OF THIS DOCUMENT FOR THE PURPOSE FOR WHICH IT IS INTENDED. THE LICENCE IS NOT TRANSFERABLE WITHOUT THE PERMISSION OF

Nominated Architect: Nick Sissons NSW ARB 7210

1. DESIGN RESOLUTION 1.1 The drawings show the general architectural intent for the purposes of this Development Application.

1.2 The internal layouts shown are indicative and subject to further detailed design 1.3 Dimensions given are general and subject to detailed design resolution 1.4 Landscaping shown is indicative only and subject to further detailed design.

1.5 The location of plant, equipment and services as shown on drawings is indicative only and subject to further detailed design development. Minor elements eg flues, vent pipes, aerials etc have been omitted for clarity

2. GRAPHIC REPRESENTATION 2.1 Generic colours have been used on to indicate the design intent and are not accurate representations of the actual colours of the selected materials. 2.2 Colours on plans are used for diagrammatic purposes and do not reflect the colours of the selected materials

3. EXISTING STRUCTURES AND SERVICES
3.1 The extent and location of the existing services and structures shown on drawings is

based on the survey information provided to date. Final locations are to be determined on

3.2 Existing levels shown on the drawings are based upon the existing survey information provided or extrapolated from existing spot levels provided. 3.3 All levels are relative to the Australian Height Datum (AHD)

<u>LEGEND</u>

PUBLIC SQUARES

AREA OF SIGNIFICANCE

PUBLIC RECREATION (RE1)

BUILDING FOOTPRINT

SHADOW CAST

EXISTING SHADOW EXTENT

— PROPOSED SHADOW EXTENT

Rev Date Revision Description A 19.10.22 DRAFT DA
1 20.04.23 DA SUBMISSION

The Trust Company (Australia) Limited as trustee for 201 Miller Sub Trust c/o LaSalle Investment Management

Scale

1 : 2000 @A1 (Half Scale @ A3) North

Project

201 Miller Street

Architect

sissons.

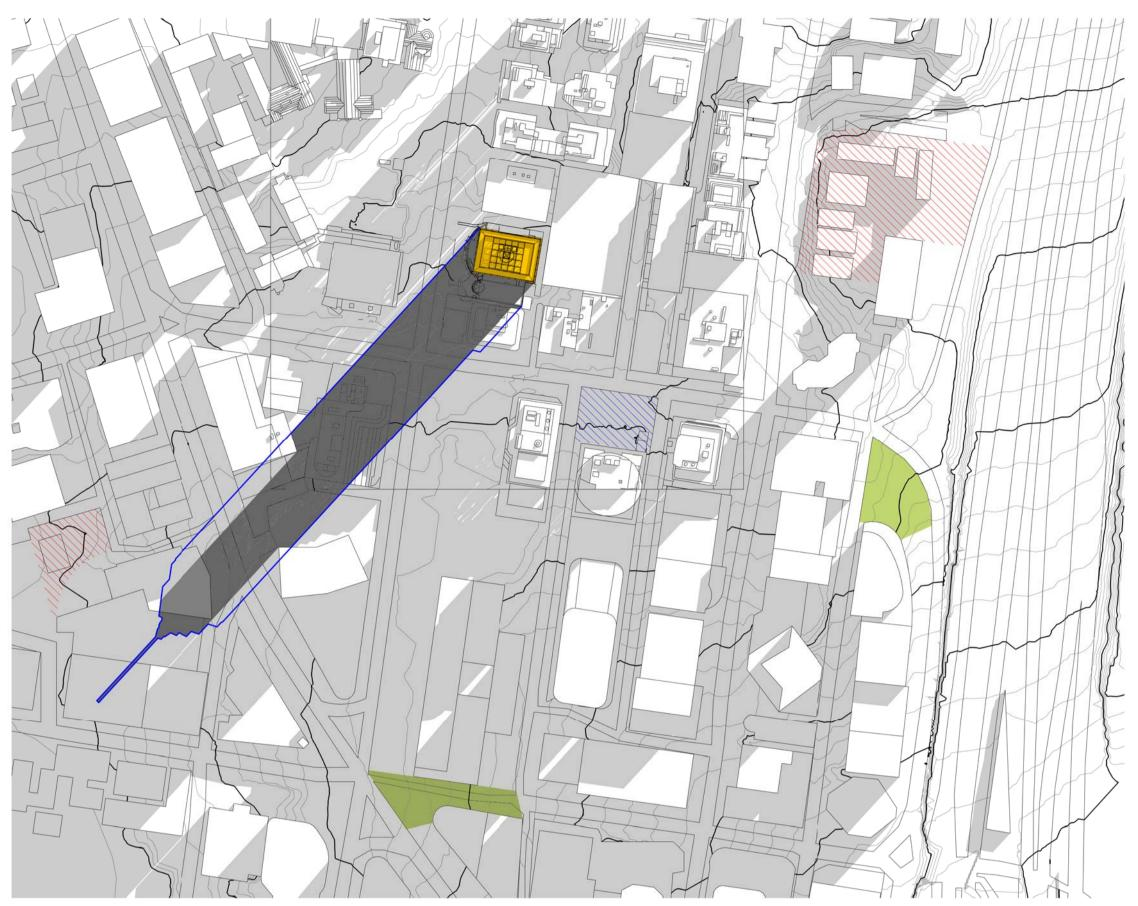
a: Level 5, 53 Berry Street, North Sydney, NSW 2060. p: 02 8904 1853

Drawing Title

EXISTING SHADOW DIAGRAMS - WINTER SOLSTICE

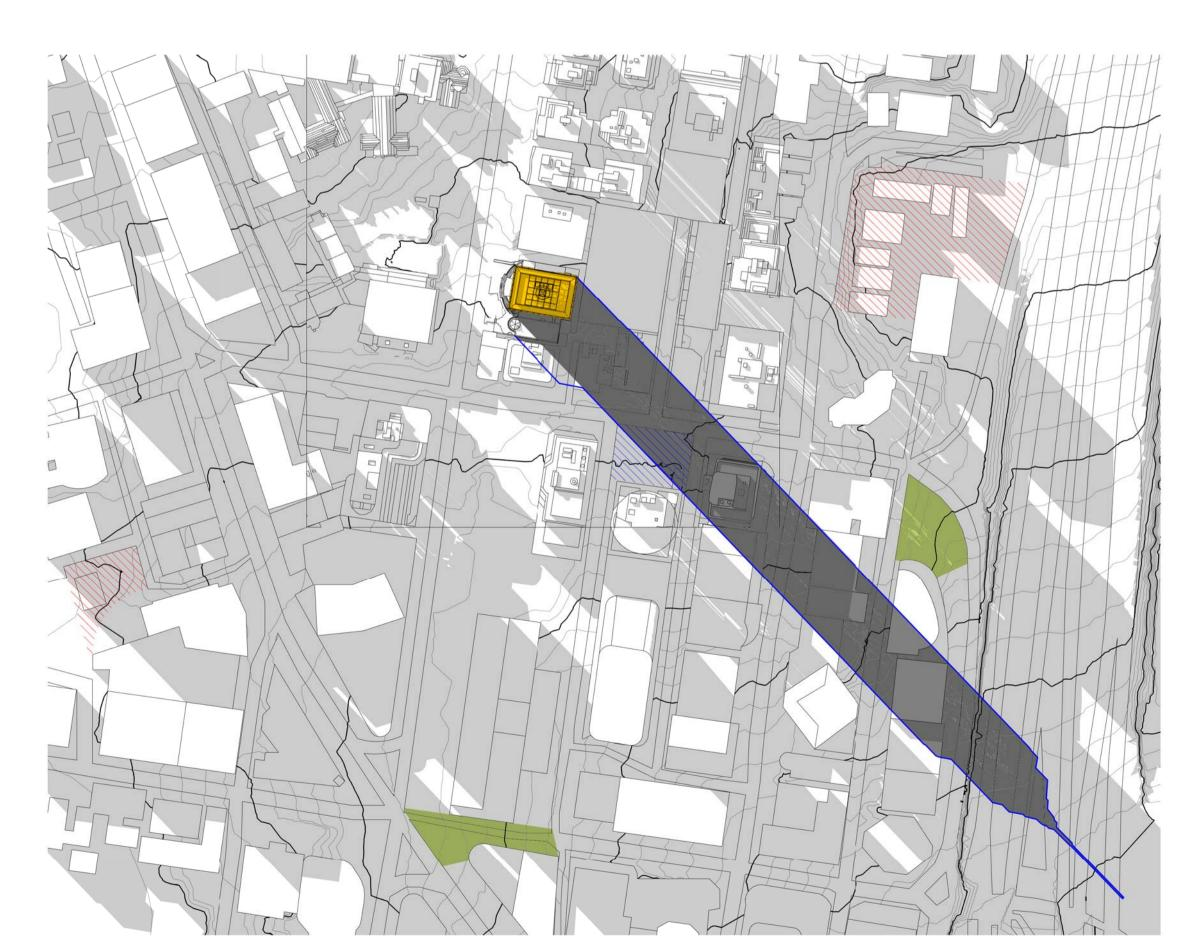
Stage Drawing No. 22-005 DA-50-31 PLANNING

DA SUBMISSION



WINTER SOLSTICE 0900 - PROPOSED

1:2000



WINTER SOLSTICE 1200 - PROPOSED



ALL EXISTING CONDITIONS TO BE CHECKED ON SITE. ALL DIMENSIONS AND SETOUTS TO BE VERIFIED PRIOR TO COMMENCEMENT ON SITE. ALL OMISSIONS OR DISCREPANCIES TO BE NOTIFIED TO THE ARCHITECT.

THE COPYRIGHT OF THIS DRAWING TOGETHER WITH ANY OTHER DOCUMENTS PREPARED BY SISSONS REMAINS THE PROPERTY OF SISSONS. SISSONS GRANTS LICENCE FOR THE USE OF THIS DOCUMENT FOR THE PURPOSE FOR WHICH IT IS INTENDED. THE LICENCE IS NOT TRANSFERABLE WITHOUT THE PERMISSION OF

Nominated Architect: Nick Sissons NSW ARB 7210

1. DESIGN RESOLUTION 1.1 The drawings show the general architectural intent for the purposes of this Development Application.

1.2 The internal layouts shown are indicative and subject to further detailed design 1.3 Dimensions given are general and subject to detailed design resolution 1.4 Landscaping shown is indicative only and subject to further detailed design.

1.5 The location of plant, equipment and services as shown on drawings is indicative only and subject to further detailed design development. Minor elements eg flues, vent pipes, aerials etc have been omitted for clarity

2. GRAPHIC REPRESENTATION 2.1 Generic colours have been used on to indicate the design intent and are not accurate representations of the actual colours of the selected materials. 2.2 Colours on plans are used for diagrammatic purposes and do not reflect the colours of the selected materials

3. EXISTING STRUCTURES AND SERVICES
3.1 The extent and location of the existing services and structures shown on drawings is based on the survey information provided to date. Final locations are to be determined on

3.2 Existing levels shown on the drawings are based upon the existing survey information provided or extrapolated from existing spot levels provided. 3.3 All levels are relative to the Australian Height Datum (AHD)

<u>LEGEND</u>

PUBLIC SQUARES

AREA OF SIGNIFICANCE

PUBLIC RECREATION (RE1)

BUILDING FOOTPRINT

SHADOW CAST

EXISTING SHADOW EXTENT

— PROPOSED SHADOW EXTENT

Rev Date Revision Description 1 20.04.23 DA SUBMISSION

The Trust Company (Australia) Limited as trustee for 201 Miller Sub Trust c/o LaSalle Investment Management

Scale

1 : 2000 @A1

(Half Scale @ A3)

Project

201 Miller Street

Architect

sissons.

a: Level 5, 53 Berry Street, North Sydney, NSW 2060. p: 02 8904 1853

Drawing Title

PROPOSED SHADOW DIAGRAMS - WINTER SOLSTICE

Project No.	Drawing No.	Stage	Rev
22-005	DA-50-32	PLANNING	1



Notes

ALL EXISTING CONDITIONS TO BE CHECKED ON SITE. ALL DIMENSIONS AND SETOUTS TO BE VERIFIED PRIOR TO COMMENCEMENT ON SITE. ALL OMISSIONS OR DISCREPANCIES TO BE NOTIFIED TO THE ARCHITECT.

THE COPYRIGHT OF THIS DRAWING TOGETHER WITH ANY OTHER DOCUMENTS PREPARED BY SISSONS REMAINS THE PROPERTY OF SISSONS. SISSONS GRANTS LICENCE FOR THE USE OF THIS DOCUMENT FOR THE PURPOSE FOR WHICH IT IS INTENDED. THE LICENCE IS NOT TRANSFERABLE WITHOUT THE PERMISSION OF SISSONS.

Nominated Architect: Nick Sissons NSW ARB 7210

DESIGN RESOLUTION
 1.1 The drawings show the general architectural intent for the purposes of this
 Development Application.
 1.2 The internal layouts shown are indicative and subject to further detailed design

development.

1.3 Dimensions given are general and subject to detailed design resolution

1.4 Landscaping shown is indicative only and subject to further detailed design.

1.5 The location of plant, equipment and services as shown on drawings is indicative only and subject to further detailed design development. Minor elements eg flues, vent pipes, aerials etc have been omitted for clarity

GRAPHIC REPRESENTATION
 Generic colours have been used on to indicate the design intent and are not accurate representations of the actual colours of the selected materials.

2.2 Colours on plans are used for diagrammatic purposes and do not reflect the colours of the selected materials

3. EXISTING STRUCTURES AND SERVICES
3.1 The extent and location of the existing services and structures shown on drawings is based on the survey information provided to date. Final locations are to be determined on

3.2 Existing levels shown on the drawings are based upon the existing survey information provided or extrapolated from existing spot levels provided.
3.3 All levels are relative to the Australian Height Datum (AHD)

Rev	Date	Revision Description
Α	19.10.22	DRAFT DA
1	20.04.23	DA SUBMISSION

Client

The Trust Company (Australia) Limited as trustee for 201 Miller Sub Trust c/o LaSalle Investment Management

Scale

(AA1
(Half Scale (3 A3))

Froject

201 Miller Street

Architect

sissons.

a: Level 5, 53 Berry Street, North Sydney, NSW 2060. p: 02 8904 1853

Drawing Title

RENDER 01 - MILLER ST (SOUTH EAST)

oject No.	Drawing No.	Stage	Rev	
2-005	DA-75-01	PLANNING	1	

DA SUBMISSION



ALL EXISTING CONDITIONS TO BE CHECKED ON SITE. ALL DIMENSIONS AND SETOUTS TO BE VERIFIED PRIOR TO COMMENCEMENT ON SITE. ALL OMISSIONS OR DISCREPANCIES TO BE NOTIFIED TO THE ARCHITECT.

THE COPYRIGHT OF THIS DRAWING TOGETHER WITH ANY OTHER DOCUMENTS PREPARED BY SISSONS REMAINS THE PROPERTY OF SISSONS. SISSONS GRANTS LICENCE FOR THE USE OF THIS DOCUMENT FOR THE PURPOSE FOR WHICH IT IS INTENDED. THE LICENCE IS NOT TRANSFERABLE WITHOUT THE PERMISSION OF

Nominated Architect: Nick Sissons NSW ARB 7210

1. DESIGN RESOLUTION

1.1 The drawings show the general architectural intent for the purposes of this Development Application.

1.2 The internal layouts shown are indicative and subject to further detailed design

1.3 Dimensions given are general and subject to detailed design resolution 1.4 Landscaping shown is indicative only and subject to further detailed design. 1.5 The location of plant, equipment and services as shown on drawings is indicative only and subject to further detailed design development. Minor elements eg flues, vent pipes, aerials etc have been omitted for clarity

2. GRAPHIC REPRESENTATION

2.1 Generic colours have been used on to indicate the design intent and are not accurate representations of the actual colours of the selected materials. 2.2 Colours on plans are used for diagrammatic purposes and do not reflect the colours of the selected materials

3. EXISTING STRUCTURES AND SERVICES

3.1 The extent and location of the existing services and structures shown on drawings is based on the survey information provided to date. Final locations are to be determined on

3.2 Existing levels shown on the drawings are based upon the existing survey information

provided or extrapolated from existing spot levels provided.

3.3 All levels are relative to the Australian Height Datum (AHD)

Rev Date Revision Description

A 19.10.22 DRAFT DA
1 20.04.23 DA SUBMISSION

The Trust Company (Australia) Limited as trustee for 201 Miller Sub Trust c/o LaSalle Investment Management

Scale (Half Scale @ A3)

Project

201 Miller Street

Architect

sissons.

a: Level 5, 53 Berry Street, North Sydney, NSW 2060. p: 02 8904 1853

Drawing Title

RENDER 02 - MILLER ST (NORTH EAST)

Project No.	Drawing No.	Stage	Rev
22-005	DA-75-02	PLANNING	1

DA SUBMISSION

